Democratizing Air Quality Data


Ambient air pollution causes 4.2 million deaths per year.

Every **20 seconds** at peak hour, an airplane lands directly over East Boston and Winthrop, releasing **harmful ultra fine particles**, putting the communities at high risk with **increased asthma rates**.




The nearest air quality monitors are at least **5 miles away** and are very **sparse**. While their data is very accurate, it is hard to access and is gathered too far to provide insight into East Boston's local air.

Existing stations are:



Large About 1/4 of a football field



>\$500,000 to install and

Existing data is:

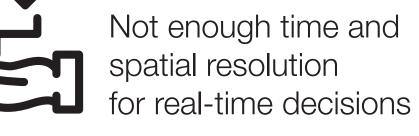


AQI metric is most easily accessible, but obscures exposure relevant data

Hard to Access



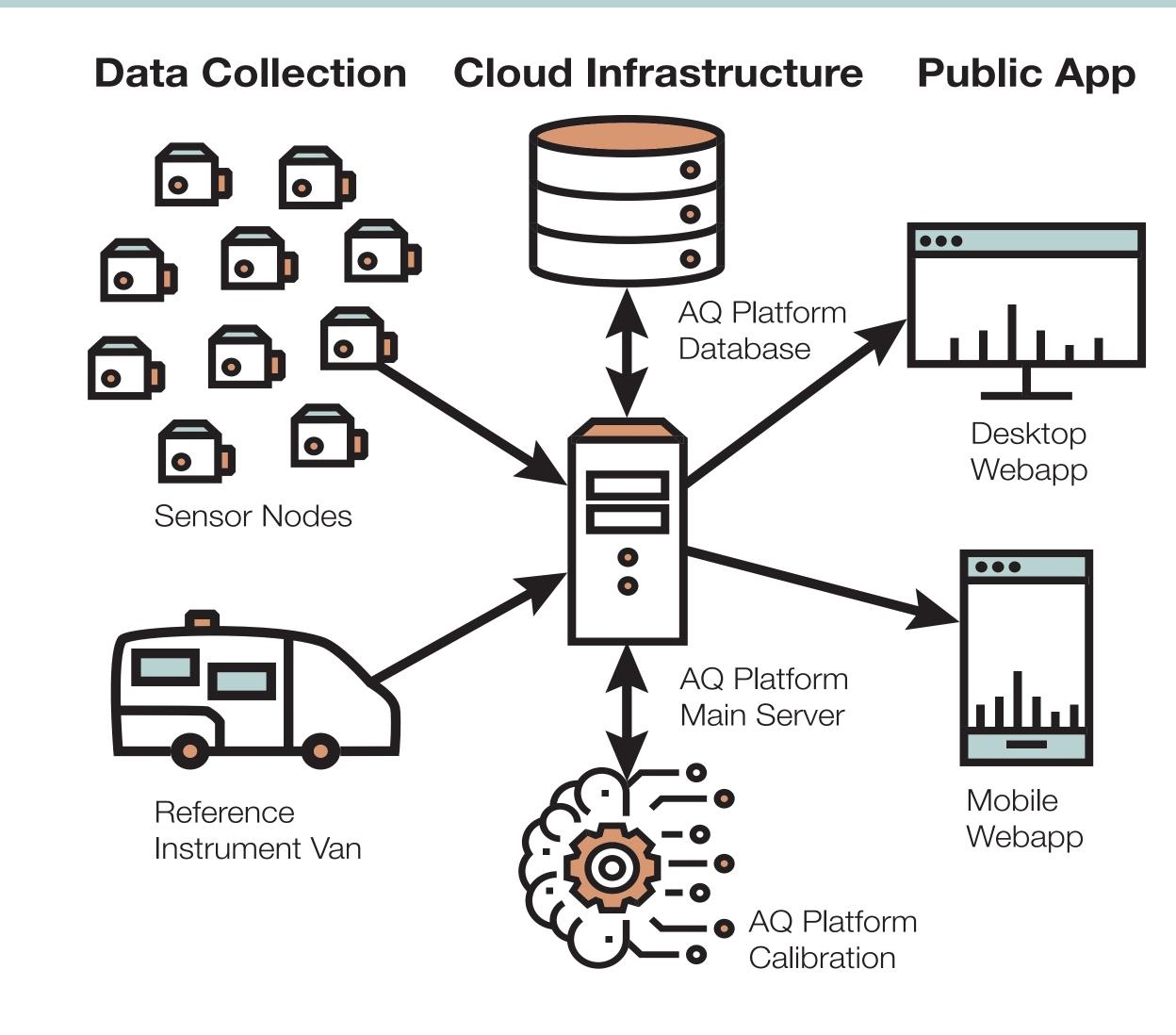
Not Actionable





To empower citizens to make real-time health decisions about the air they breathe, we need to collect and analyze data with **more time and spatial resolution**.

We built a dense **pilot network** with Aerodyne's small, low-cost air quality sensors and an Olin reference van.



The data is publicly available through an accessible, real-time interface. Citizens can stay **informed** and **act** on data. Researchers can **manage their own sensor networks**.



Air Inc. will leverage the app to engage and activate the community



QuantAQ, a startup, will continue the platform's development and increase its capabilities



The 2018-2019 SCOPE Team:
Jared Briskman, Lauren Gulland
Sam Myers, Taylor Sheneman
Katerina Soltan



Faculty Advisor:
Scott Hersey
Aerodyne Research Liaison:
Eben Cross



Subject Matter Expert:
David Hagan
Special Thanks:
Katherine Butler, Tommy Weir



